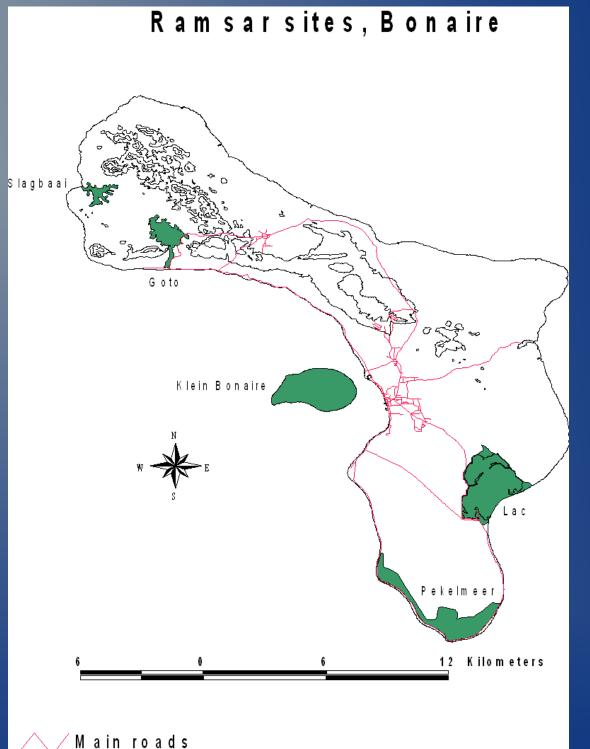


# Ramsar in the Dutch Caribbean

Netherlands Antilles and Aruba

# Kingdom of the Netherlands Ratification in 1980

```
With ratification of the wetlands treaty six sites
were designated in the Caribbean:
Spaans Lagoen (Aruba)
Het Pekelmeer (Bonaire)
Het Lac (Bonaire)
Gotomeer (Bonaire)
Slagbaai (Bonaire)
Klein Bonaire (Bonaire)
```



Main roads Contour interval 50 m.

Domoor cites





### Spatial Planning and Ramsar

- 1. Vision (General Commitment)
- 2.Integral Approach/Data Collection ans visions
  - Spatial Planning Dep.
  - Economic Dep.
  - Environmental Dep. (i.e. IBA's, Ramsar etc)
  - Agricultural Dep.
- 3.Independent Assessment (consultant)
  - Strategic Environmental Impact Assess.
  - Spatial Plan

### Spatial Planning and Ramsar

- 4. GIS
- 2. Legally Binding
- 3. Periodical Evaluation


#### - ARUBA -

- Spaans Lagoen -

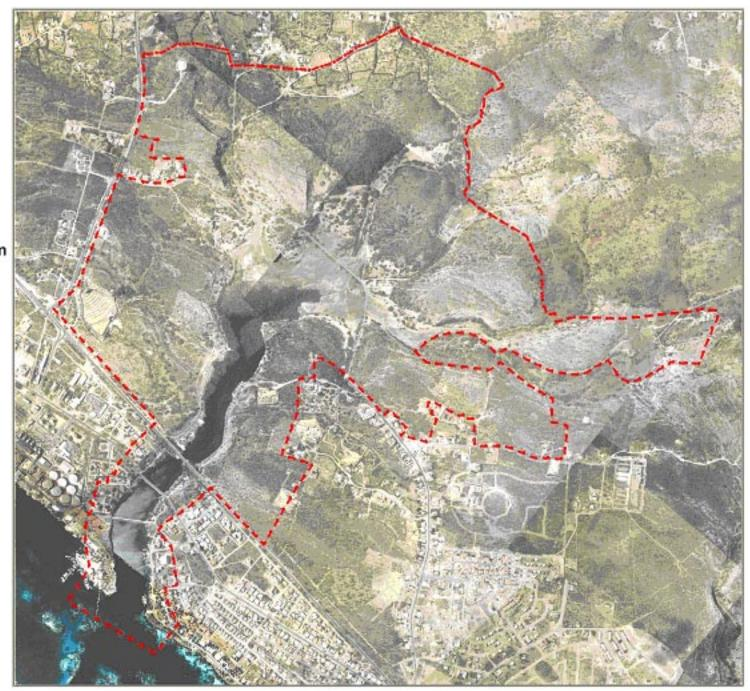


#### Kaart Begrenzing gebied Spaans Lagoen

#### Legenda



Schaal 1:10,000



## Aruba – Spaans lagoen

### Not officially measured

- No local legislation
- No management organization
- No political interest
- 2006 policy plan larger area
- Spatial development plan 2009
- Daily management

### Aruba Bubali pond

### Bird refugee pond

- No identified Ramsar site
- Filtered wastewater
- In touristic area
- Daily management
- Is it wise to give it the Ramsar-status